

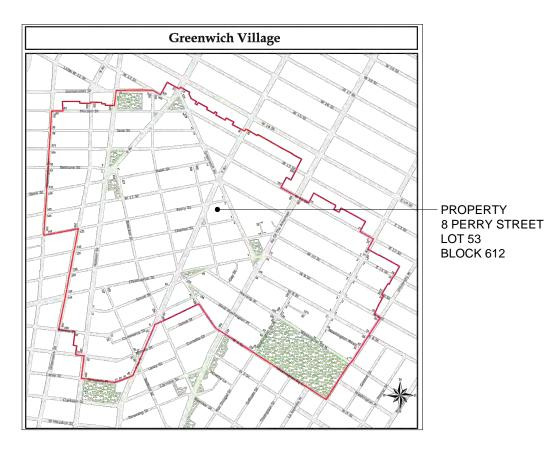


PIOT PIAN
8 PERRY STREET
NEW YORK, NY 10014

BLOCK NO.: 612
LOT NO.: 53
COMMUNITY BOARD: 102
ZONING DISTRICT: C2-6
ZONING MAP NUMBER: 12a

AREA OF WORK

## 2 8 PERRY STREET EXISTING FRONT FACADE & ADJACENT BUILDINGS



PROJECT NAME

Key Plan

TOWN HOUSE RENOVATION

8 PERRY STREET NEW YORK, NEW YORK 10014

NYC DOB No.:

 DATE
 6-10-2016
 DRAWN BY
 GV

 SCALE
 CHECKED BY
 XX

 JOB No.
 15-059-100
 XX


GREENWICH VILLAGE LANDMARK DISTRICT

SEAL

DRAWING No.

LPC-001
DRAWING OF

2 GREENWICH VILLAGE HISTORIC DISTRICT MAP







Piot Pian 8 PERRY STREET NEW YORK, NY 10014

BLOCK NO.: 612 LOT NO.: 53 COMMUNITY BOARD: 102 ZONING DISTRICT: C2-6 ZONING MAP NUMBER: 12a

AREA OF WORK

TOWN HOUSE RENOVATION 8 PERRY STREET NEW YORK, NEW YORK 10014

EXISTING CONDITIONS FRONT FACADE

DRAWING No.

LPC-002

DRAWING OF



HISTORIC PHOTO FROM 1932 ( NEW YORK PUBLIC LIBRARY )
PERRY STREET - VIEW FROM SOUTH WEST CORNER OF 7TH AVENUE AND 11TH STREET



HISTORIC PHOTO FROM 1937 ( NEW YORK PUBLIC LIBRARY )
PERRY STREET - VIEW FROM WEST SIDE OF 7TH AVENUE MID BLOCK BETWEEN 11TH STREET AND PERRY STREET

GV-HD

cont.

PERRY STREET South Side (Betw. Greenwich Aye. & Seyenth Ave. So.)

brick houses remain. They are set back from the sidewalk and, except for No. 8, retain their original stoops with handsome ironwork. The upper floors, with their attractive diminutive brackets supporting the roof cornices and double-hung windows with heavy, vertical, central muntins, are the Italianate originals. Likewise in that style are the parlor floor windows at Nos. 4, 6 and 8, which are floor-length casements with iron railings and transoms above. Except for its windows with raised sills at the first floor, No. 10 is the prototype and, with its rusticated base, gives most nearly the original appearance of the houses in this row. Added about 1860 at the entrance of No. 10 are a superb pair of paneled double doors. Their central panels, with arched ends, are ornately decorated under the new influence of the French Second Empire. The painter Rockwell Kent I ved at No. 4 around

LANDMARKS PRESERVATION COMMISSION - DESIGNATION REPORT - GREENWICH VILLAGE HISTORIC DISTRICT - 1969



HISTORIC PHOTO FROM 1940 (MUNICIPAL ARCHIVES)
PERRY STREET - VIEW FROM NORTH EAST CORNER OF 7TH AVE AND PERRY STREET



AREA 7

schrimmer design group, llc 200 west 41st street suite 1906 new york, ny 10036

No DEV DATE

DESCRIPTIO

Plot Plan

8 PERRY STREET
NEW YORK, NY 10014

BLOCK NO.: 612
LOT NO.: 53

COMMUNITY BOARD: 102
ZONING DISTRICT: C2-6
ZONING MAP NUMBER: 12a

Key P

PROJECT NAME

TOWN HOUSE RENOVATION

8 PERRY STREET NEW YORK, NEW YORK 10014

NYC DOB No.

 DATE
 6-10-2016
 DRAWN BY
 GV

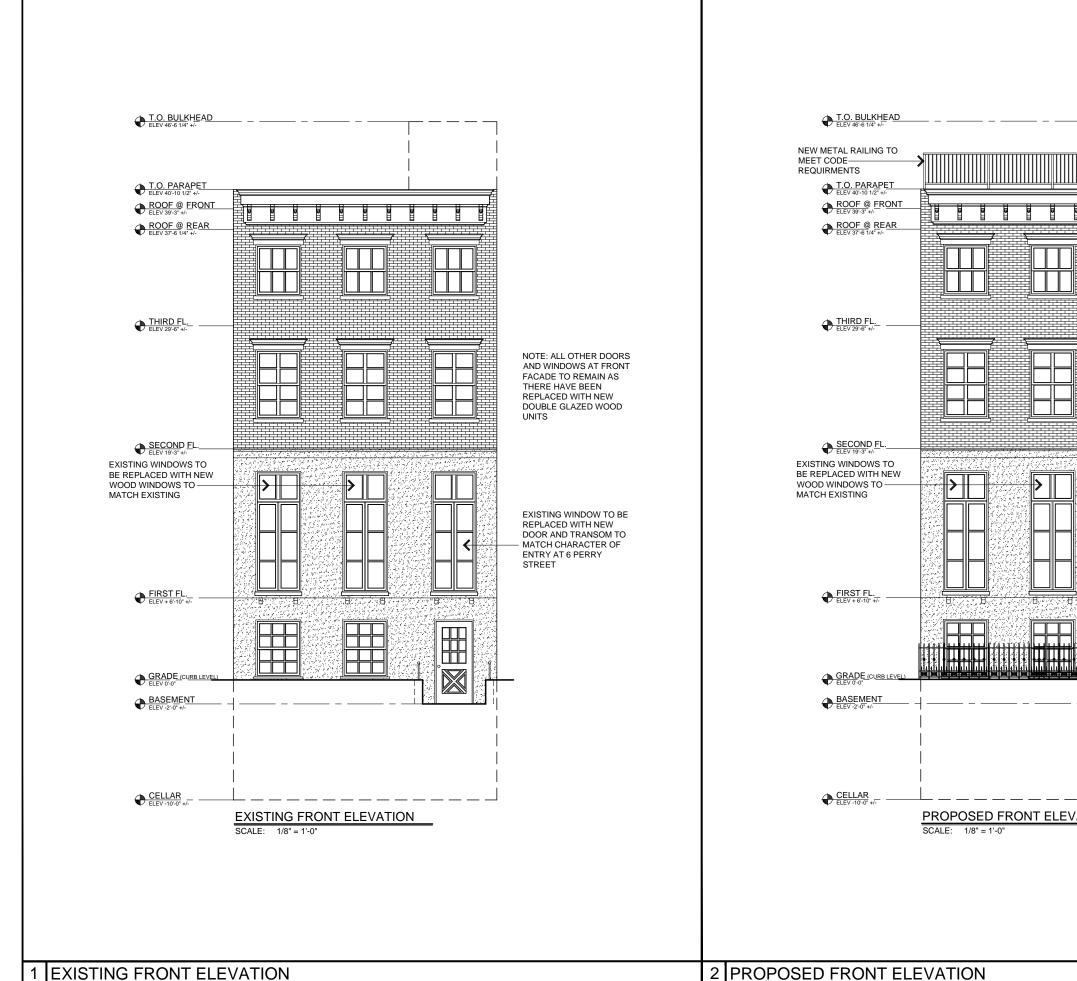
 SCALE
 CHECKED BY
 XX

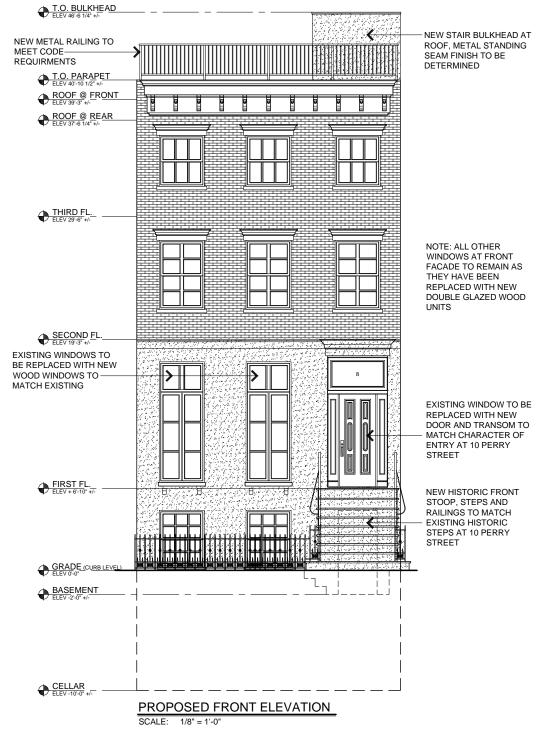
 JOB No.
 15-059.100

HISTORIC PHOTOS

SEAL

DRAWING No.







200 west 41st street suite 1906 new york, ny 10036

8 PERRY STREET NEW YORK, NY 10014 BLOCK NO.: 612 LOT NO.: 53 COMMUNITY BOARD: 102 ZONING DISTRICT: C2-6 ZONING MAP NUMBER: 12a AREA OF WORK

Key Plan

PROJECT NAME

TOWN HOUSE RENOVATION

8 PERRY STREET NEW YORK, NEW YORK 10014

**EXISTING AND** PROPOSED FRONT **FACADE ELEVATION** 

SEAL

DRAWING No.


LPC-004 DRAWING OF



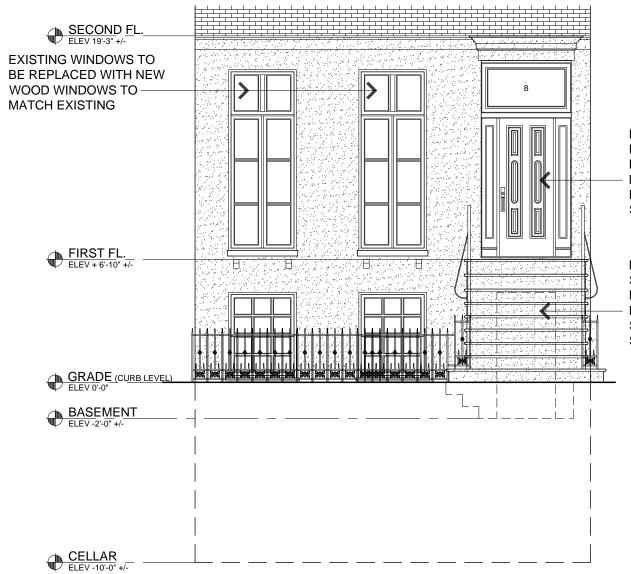
PROPOSED NEW BROWNSTONE STOOP, STEPS, AND RAILINGS TO MATCH HISTORIC ORIGINAL (PHOTO OF 10 PERRY STREET ORIGINAL AS PER LPC REPORT)



PROPOSED NEW BROWNSTONE STOOP, STEPS, AND RAILINGS TO MATCH HISTORIC ORIGINAL (PHOTO OF 10 PERRY STREET ORIGINAL AS PER LPC REPORT)



PROPOSED NEW BROWNSTONE STOOP, STEPS, AND RAILINGS TO MATCH HISTORIC ORIGINAL (PHOTO OF 10 PERRY STREET ORIGINAL AS PER LPC REPORT)



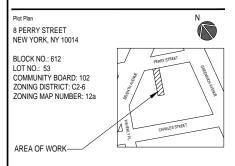
EXISTING WINDOW TO BE REPLACED WITH NEW DOOR AND TRANSOM TO MATCH CHARACTER OF ENTRY AT 10 PERRY STREET

NEW HISTORIC FRONT STOOP, STEPS AND RAILINGS TO MATCH EXISTING HISTORIC STEPS AT 10 PERRY STREET



schrimmer design group, llc 200 west 41st street suite 1906 new york, ny 10036

No. REV. DA



PROJECT NAM

TOWN HOUSE RENOVATION

8 PERRY STREET NEW YORK, NEW YORK 10014

NYC DOB N

DATE	6-10-2016	DRAWN BY	GW
SCALE		CHECKED BY	ХХ
JOB No.	15-059.100		

ENLARGED PROPOSED FRONT ELEVATION ENTRY AND REFERENCE PHOTOS

SEAL

DRAWING No.

LPC-005

PROPOSED FRONT ELEVATION

SCALE: 1/8" = 1'-0"



SUBJECT PROPERTY 8 PERRY STREET **EXISTING REAR FACADE** 




8 PERRY STREET NEW YORK, NY 10014 BLOCK NO.: 612 LOT NO.: 53 COMMUNITY BOARD: 102 ZONING DISTRICT: C2-6 ZONING MAP NUMBER: 12a

AREA OF WORK


TOWN HOUSE RENOVATION 8 PERRY STREET NEW YORK, NEW YORK 10014

**EXISTING CONDITIONS** PHOTOS REAR ELEVATION

DRAWING No.



**EXISTING PARTIAL WIDTH 3 STORY ADDITION** ADJACENT AT 6 PERRY STREET AND FULL WIDTH 3 STORY ADDITION AT 4 PERRY STREET



**EXISTING FULL WIDTH 2 STORY ADDITION** ADJACENT AT 10 PERRY STREET



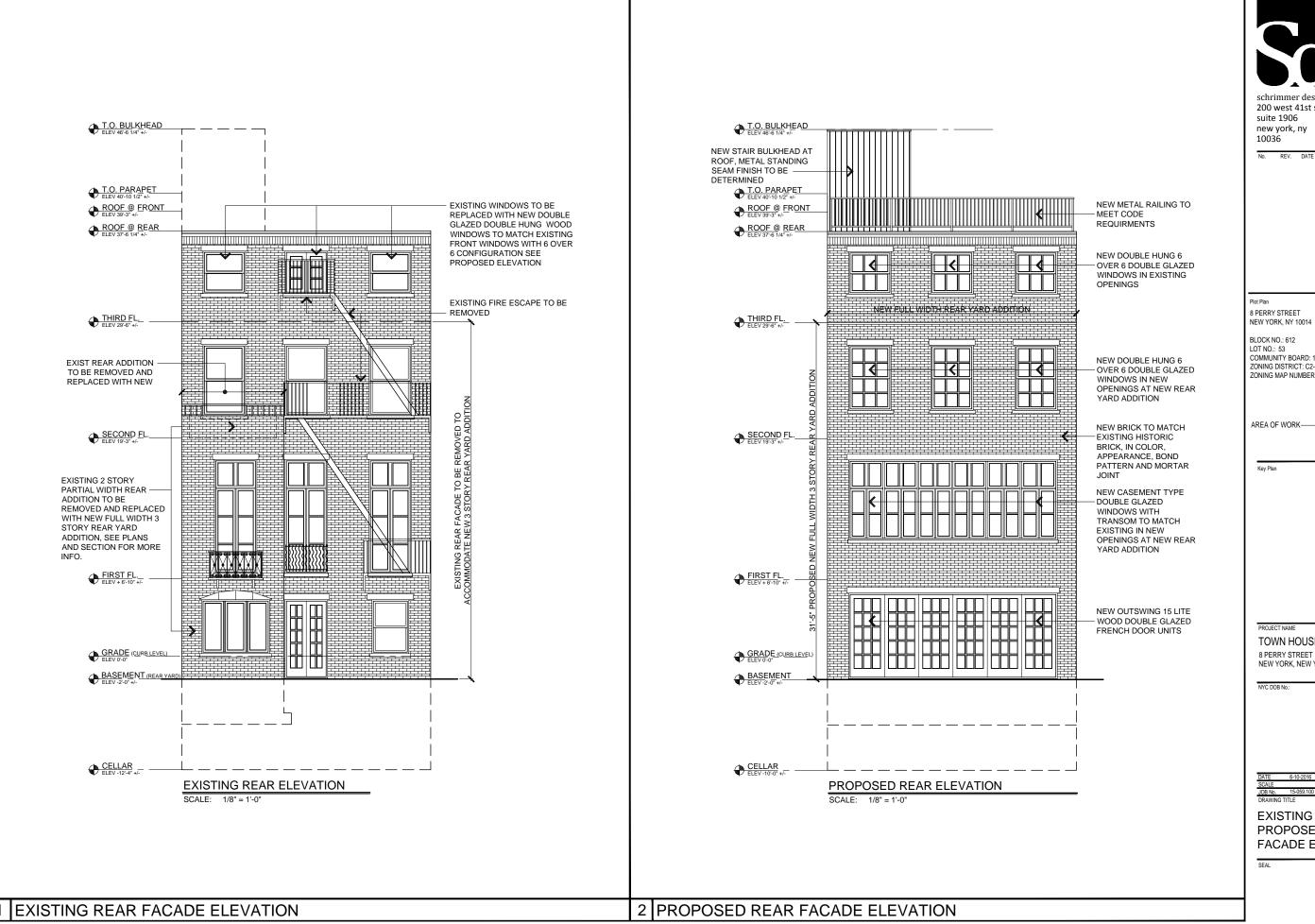
8 PERRY STREET NEW YORK, NY 10014

BLOCK NO.: 612 LOT NO.: 53 COMMUNITY BOARD: 102 ZONING DISTRICT: C2-6 ZONING MAP NUMBER: 12a

AREA OF WORK

TOWN HOUSE RENOVATION 8 PERRY STREET NEW YORK, NEW YORK 10014

**EXISTING CONDITIONS** PHOTOS REAR ADDITIONS AT ADJACENT PROPERTIES





DESCRIPTION

NEW YORK, NY 10014 COMMUNITY BOARD: 102 ZONING DISTRICT: C2-6 ZONING MAP NUMBER: 12a

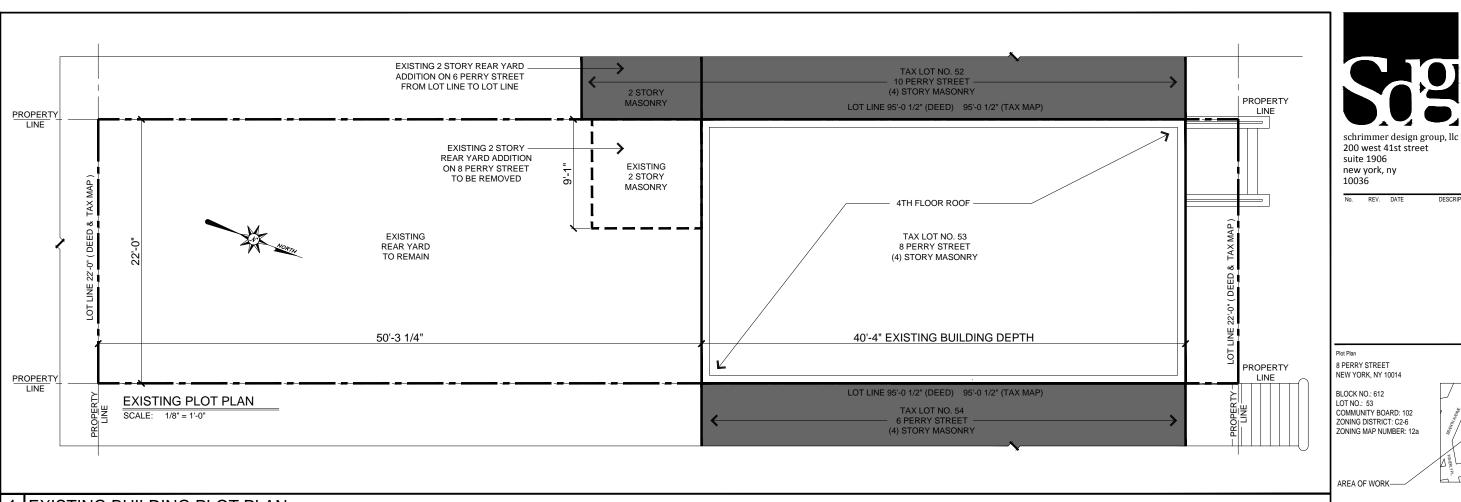
TOWN HOUSE RENOVATION

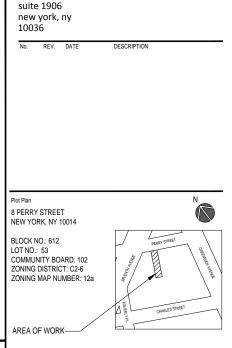
NEW YORK, NEW YORK 10014

**EXISTING AND** PROPOSED REAR **FACADE ELEVATIONS** 

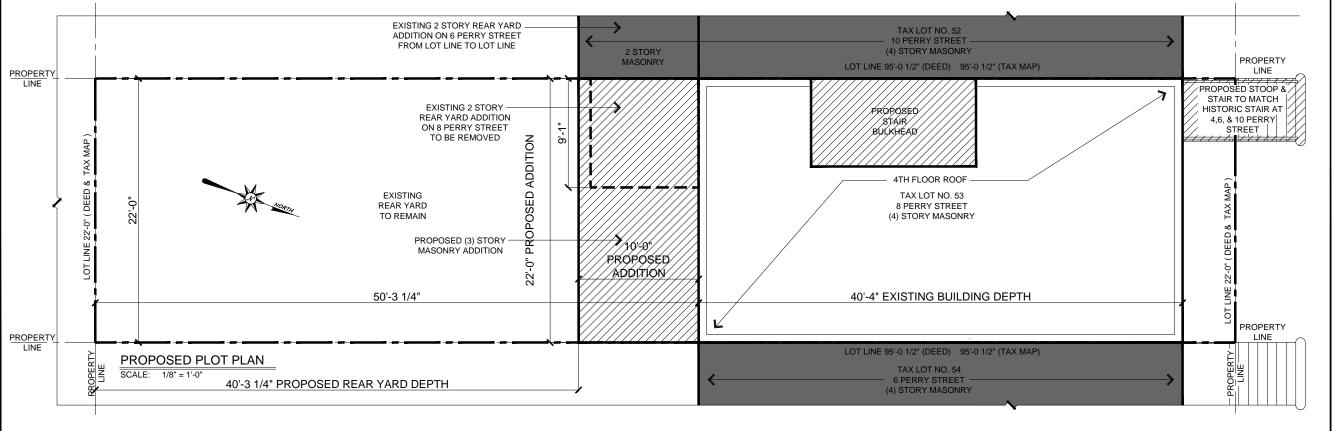
DRAWING No.

LPC-008 DRAWING OF





## EXISTING BUILDING PLOT PLAN



TOWN HOUSE RENOVATION

8 PERRY STREET NEW YORK, NEW YORK 10014

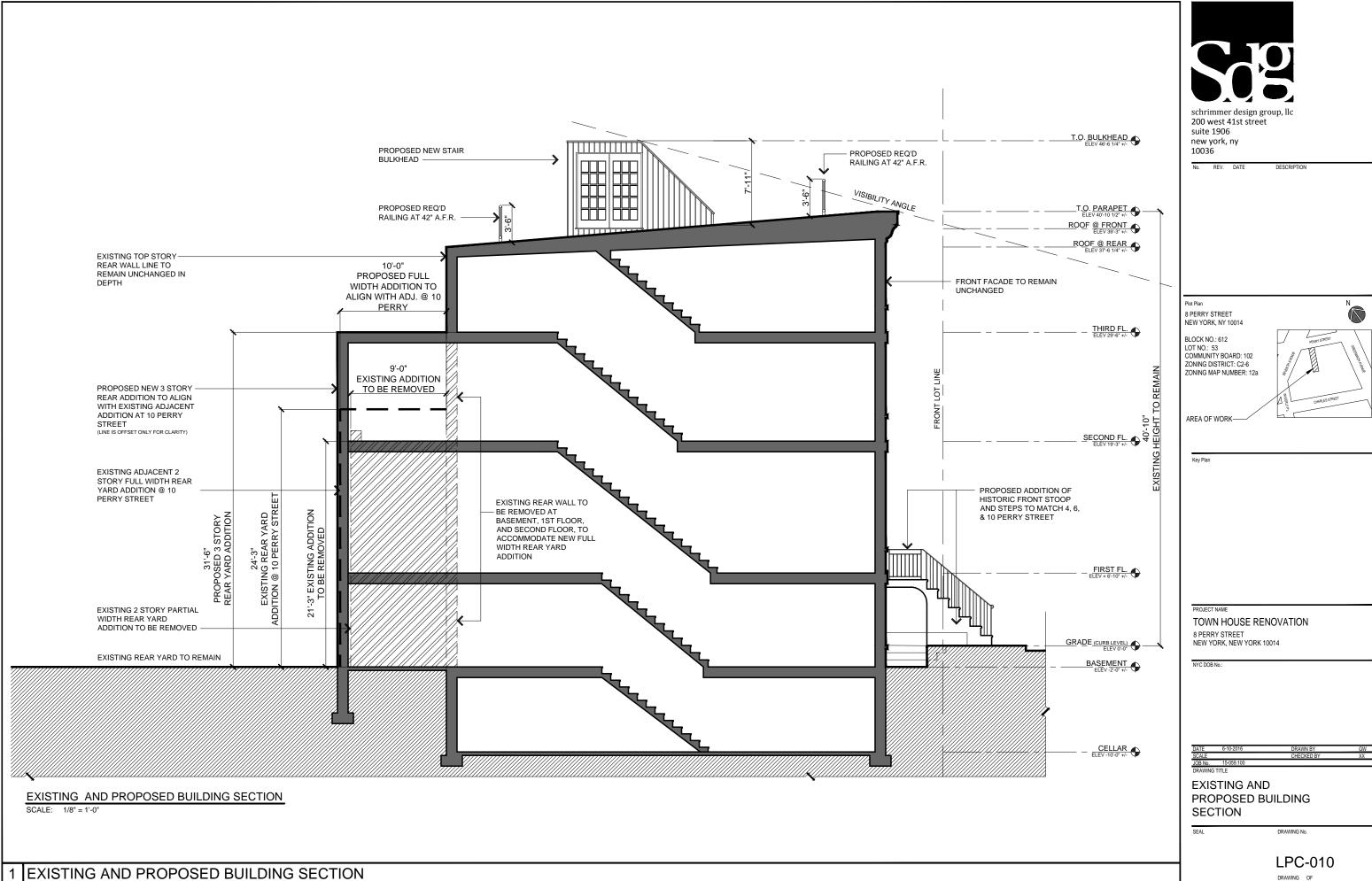
DATE	6-10-2016	DRAWN BY	GW
SCALE		CHECKED BY	XX
JOB No.	15-059.100		

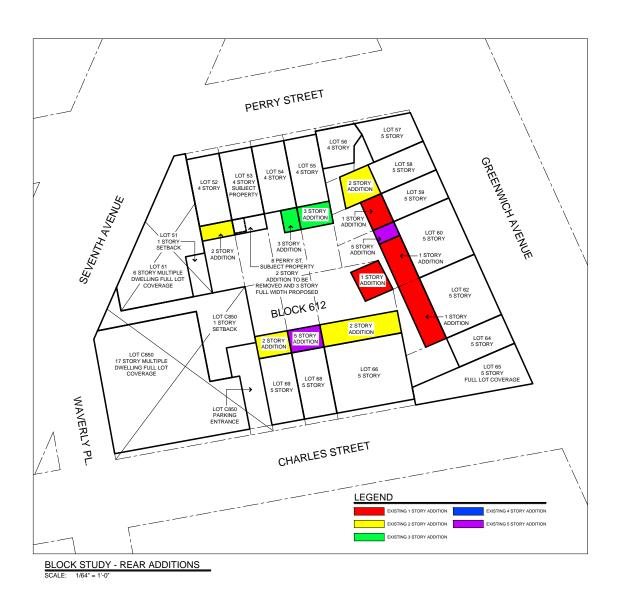
PLOT PLANS **EXISTING & PROPOSED** 


DRAWING No.

LPC-009 DRAWING OF

2 PROPOSED BUILDING PLOT PLAN



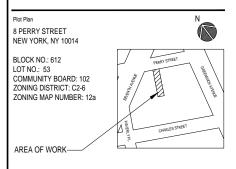




SATELLITE IMAGE OF BLOCK 612 SHOWING REAR YARD ADDITIONS



new york, ny 10036



TOWN HOUSE RENOVATION

8 PERRY STREET NEW YORK, NEW YORK 10014

DATE	6-10-2016	DRAWN BY	GW
SCALE		CHECKED BY	XX
JOB No.	15-059.100		
DDAMMA	TITLE		

**BLOCK PLAN AND** SATELLITE IMAGE **REAR YARD ADDITIONS** 

DRAWING No.

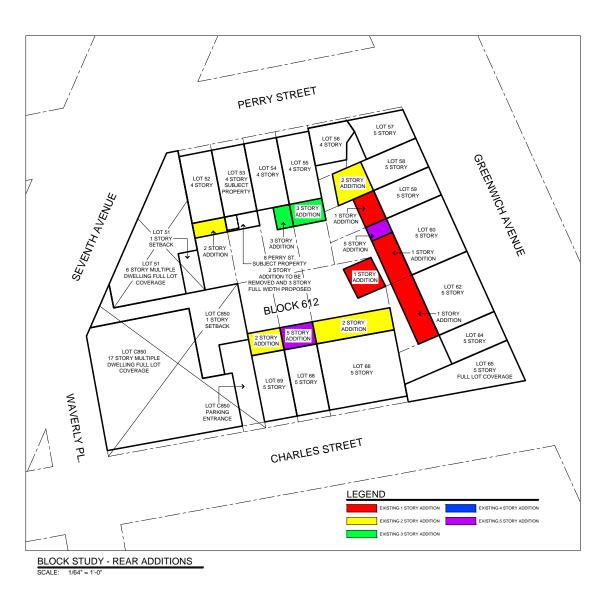
LPC-011 DRAWING OF



EXISTING 5 STORY REAR ADDITION AT LOT 69 11 CHARLES STREET



EXISTING 2 STORY REAR ADDITION AT LOT 68 9 CHARLES STREET





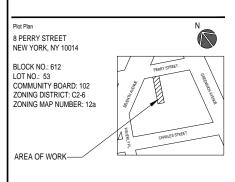
EXISTING25 STORY REAR ADDITION AT LOT 66 5 CHARLES STREET



EXISTING25 STORY REAR ADDITION AT LOT 66 5 CHARLES STREET



REV. DATE DESC



PROJECT NA

TOWN HOUSE RENOVATION

8 PERRY STREET NEW YORK, NEW YORK 10014

NYC DOB No.

 DATE
 6-10-2016
 DRAWN BY
 GW

 SCALE
 CHECKED BY
 XX

 JOB No.
 15-059.100

BLOCK PLAN AND PHOTOS OF REAR YARD ADDITIONS

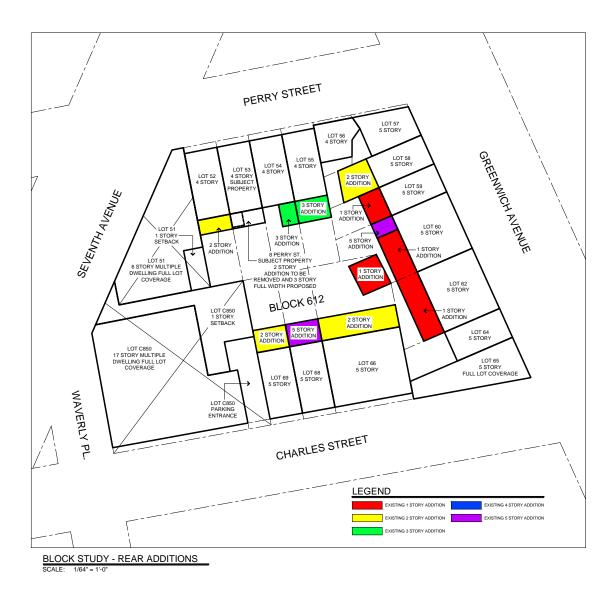
[




EXISTING 5 STORY REAR ADDITION AT LOT 52 10 PERRY STREET



EXISTING 2 STORY REAR ADDITION AT LOT 53 SUBJECT PROPERTY 8 PERRY STREET





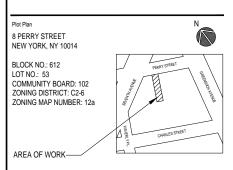
EXISTING 3 STORY REAR ADDITION AT LOT 54 6 PERRY STREET



EXISTING 3 STORY REAR ADDITION AT LOT 55 4 PERRY STREET



REV DATE



PROJECT NAM

TOWN HOUSE RENOVATION

8 PERRY STREET NEW YORK, NEW YORK 10014

NYC DOB No.:


 DATE
 6-10-2016
 DRAWN BY
 GW

 SCALE
 CHECKED BY
 XX

 JOB No.
 15-059.100

BLOCK PLAN AND PHOTOS OF REAR YARD ADDITIONS

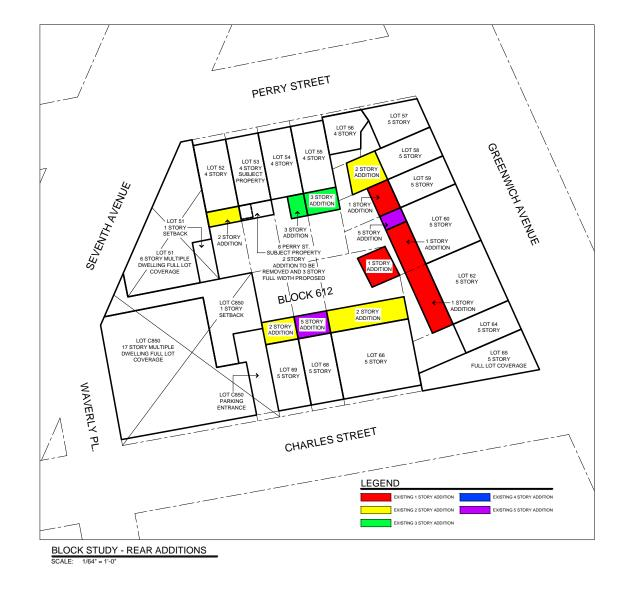
DRAWIN




EXISTING 2 STORY REAR ADDITION AT LOT 58 53 GREENWICH AVENUE




EXISTING 1 STORY REAR ADDITION AT LOT 59 51 GREENWICH AVENUE





EXISTING 5 STORY REAR ADDITION AT LOT 60 49 GREENWICH AVENUE

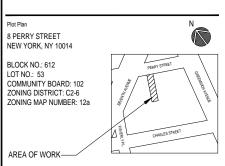


EXISTING 1 STORY REAR ADDITION AT LOTS 60 & 62 49 & 45 GREENWICH AVENUE



10036

REV. DATE DESCRIPTI



Key Pla

PROJECT NA

TOWN HOUSE RENOVATION

8 PERRY STREET NEW YORK, NEW YORK 10014

NYC DOB No.:

 DATE
 6-10-2016
 DRAWN BY
 GW

 SCALE
 CHECKED BY
 XX

 JOB No.
 15-059.100

PROPOSED FRONT ELEVATION AND REFERENCE PHOTOS

DRAWING No.



schrimmer design group, llc 200 west 41st street

No. REV. DATE DESCRIPTION

8 PERRY STREET NEW YORK, NY 10014 BLOCK NO.: 612 LOT NO.: 53 COMMUNITY BOARD: 102 ZONING DISTRICT: C2-6 ZONING MAP NUMBER: 12a AREA OF WORK

TOWN HOUSE RENOVATION

8 PERRY STREET NEW YORK, NEW YORK 10014

**EXISTING FLOOR** PLANS

DRAWING No.

LPC-015 DRAWING OF



DESCRIPTION

8 PERRY STREET NEW YORK, NY 10014 BLOCK NO.: 612 LOT NO.: 53 COMMUNITY BOARD: 102 ZONING DISTRICT: C2-6 ZONING MAP NUMBER: 12a AREA OF WORK

TOWN HOUSE RENOVATION

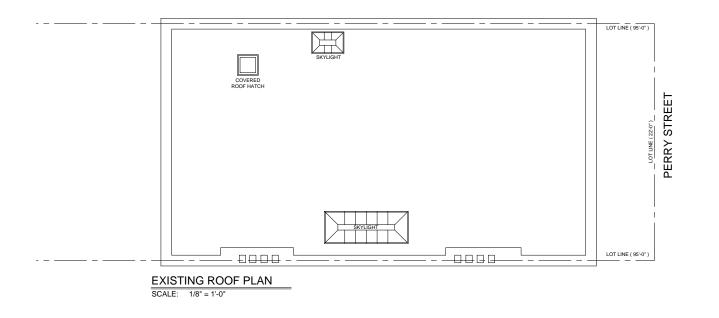
8 PERRY STREET

NEW YORK, NEW YORK 10014

PROPOSED FLOOR PLANS

DRAWING No.

LPC-016 DRAWING OF





10036

DESCRIPTIO

8 PERRY STREET NEW YORK, NY 10014

BLOCK NO.: 612 LOT NO.: 53 COMMUNITY BOARD: 102 ZONING DISTRICT: C2-6 ZONING MAP NUMBER: 12a

AREA OF WORK

14 81

PROJECT NAME

TOWN HOUSE RENOVATION

8 PERRY STREET NEW YORK, NEW YORK 10014

NYC DOB No.:

 DATE
 6-10-2016
 DRAWN BY
 GW

 SCALE
 CHECKED BY
 XX

 JOR No.
 15-059 100
 XX

WING TITLE

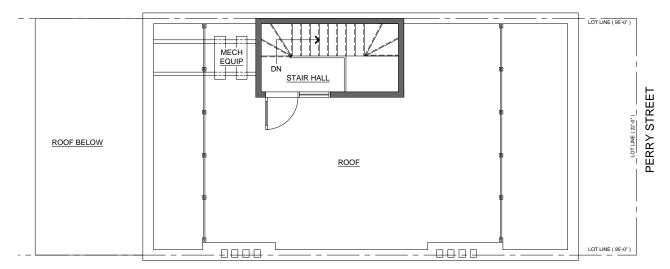
EXISTING AND PROPOSED ROOF PLANS

SEAL

DRAWING No.

LPC-017
DRAWING OF






PROPOSED ROOF PLAN


SCALE: 1/8" = 1'-0"



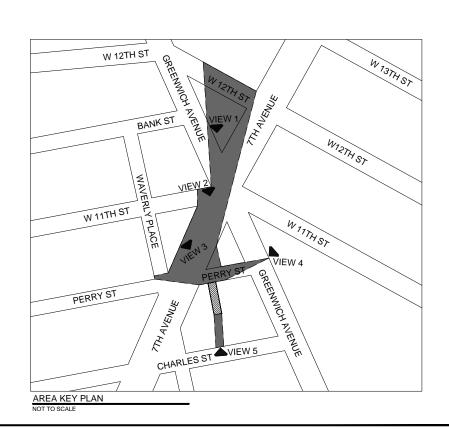
VIEW NO. 1 SOUTH SIDE OF GREENWICH AVENUE MID BLOCK BETWEEN 7TH AVENUE AND BANK STREET



ENLARGED VIEW NO. 1 - MONTAGE SHOWING RAILINGS SOUTH SIDE OF GREENWICH AVENUE MID BLOCK BETWEEN 7TH AVENUE AND BANK STREET



ENLARGED VIEW NO. 1 SOUTH SIDE OF GREENWICH AVENUE MID BLOCK BETWEEN 7TH AVENUE AND BANK STREET





No. REV. DATE

Plot Plan
8 PERRY STREET
NEW YORK, NY 10014
BLOCK NO: 612
LOT NO: 53
COMMUNITY BOARD: 102
ZONING DISTRICT: C2-6
ZONING MAP NUMBER: 12a

Key Pla

PROJECT N

TOWN HOUSE RENOVATION

8 PERRY STREET NEW YORK, NEW YORK 10014

DATE 6-10-2016 DRAWN BY GW
CALE CHECKED BY XX

**VISIBILITY PHOTOS** 

L

LPC-018

DRAWING No.



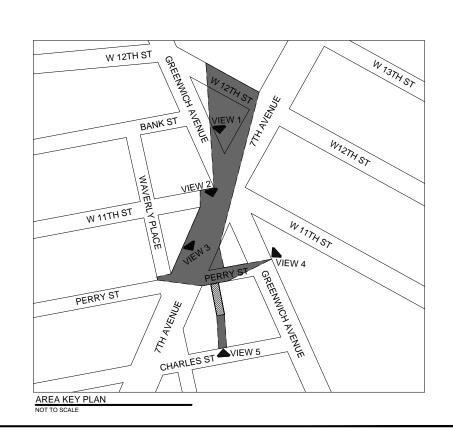
VIEW NO. 2 NORTH WEST CORNER OF 7TH AVENUE AND 11TH STREET



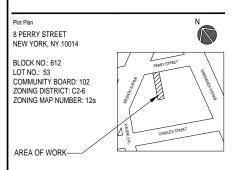
ENLARGED VIEW NO. 2 - MONTAGE SHOWING RAILINGS NORTH WEST CORNER OF 7TH AVENUE AND 11TH STREET



ENLARGED VIEW NO. 2 NORTH WEST CORNER OF 7TH AVENUE AND 11TH STREET







TOWN HOUSE RENOVATION


8 PERRY STREET NEW YORK, NEW YORK 10014

VISIBILITY PHOTOS

DRAWING No.



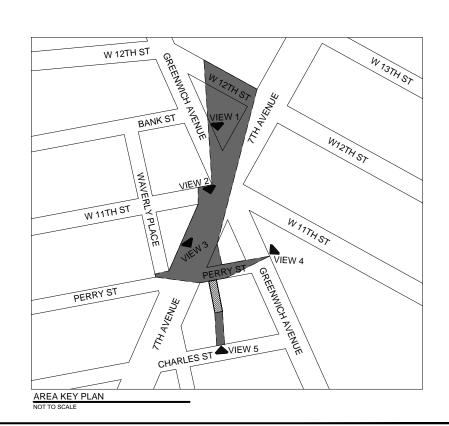
VIEW NO. 3 WEST SIDE OF 7TH AVENUE MID BLOCK BETWEEN 11TH STREET AND PERRY STREET



ENLARGED VIEW NO. 3 - MONTAGE SHOWING RAILINGS
WEST SIDE OF 7TH AVENUE MID BLOCK BETWEEN 11TH STREET AND
PERRY STREET



ENLARGED VIEW NO. 3
WEST SIDE OF 7TH AVENUE MID BLOCK BETWEEN 11TH STREET AND PERRY STREET





DEV DATE

Plot Pian

8 PERRY STREET
NEW YORK, NY 10014

BLOCK NO.: 612
LOT NO.: 53
COMMUNITY BOARD: 102
ZONING DISTRICT: C2-6
ZONING MAP NUMBER: 12a

AREA OF WORK

Key

PROJECT NAM

TOWN HOUSE RENOVATION

8 PERRY STREET NEW YORK, NEW YORK 10014

NYC DOB No.:

ATE 6-10-2016 DRAWN BY GW

CALE CHECKED BY XX

OB No. 15-059-100

**VISIBILITY PHOTOS** 

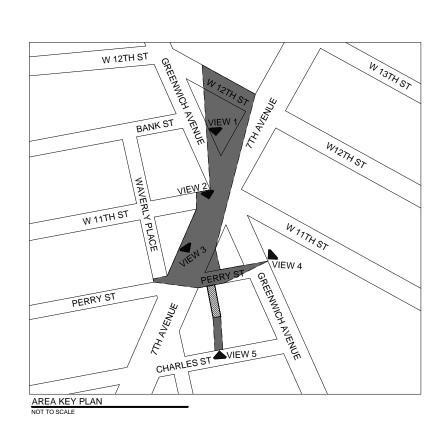
DRAWING No.



VIEW NO. 4 WEST SIDE OF GREENWICH AVENUE AT CORNER OF PERRY STREET



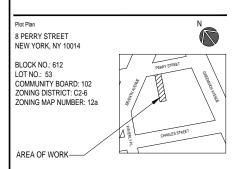
ENLARGED VIEW NO. 4
WEST SIDE OF GREENWICH AVENUE AT CORNER OF PERRY STREET





lo DEV DATE

DESCRIPTION



Key Pla

PROJECT NA

TOWN HOUSE RENOVATION

8 PERRY STREET NEW YORK, NEW YORK 10014

NYC DOB No.

 DATE
 6-10-2016
 DRAWN BY
 GW

 SCALE
 CHECKED BY
 XX

 IOB No.
 15-059.100

VISIBILITY PHOTOS


DRAWING No.



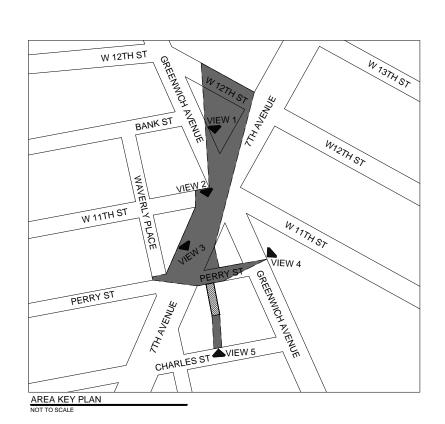
VIEW NO. 5 - REAR FACADE NORTH SIDE OF CHARLES STREET MID BLOCK AT DRIVEWAY



VIEW NO. 5 - REAR FACADE - MONTAGE SHOWING REAR ADDITION, BULKHEAD AND RAILING NORTH SIDE OF CHARLES STREET MID BLOCK AT DRIVEWAY



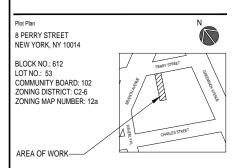
ENLARGED VIEW NO. 5 - REAR FACADE NORTH SIDE OF CHARLES STREET MID BLOCK AT DRIVEWAY





REV DATE

ATE DESCRIP



Key Pla

PROJECT N

TOWN HOUSE RENOVATION

8 PERRY STREET NEW YORK, NEW YORK 10014

NYC DOB No.:

 DATE
 6-10-2016
 DRAWN BY
 GW

 SCALE
 CHECKED BY
 XX

 JOB No.
 15-059.100

VISIBILITY PHOTOS

SEAL

DRAWING I